#### CONTACTS

Police, Fire Ambulance Mt Buller Mt Stirling 03 5777 6077 Resort Management 03 5777 7800 Buller Ski Lifts Accommodation 1800 BULLER RACV 13 11 11 Mt Buller Towing 0427 077 572

#### **Bike Suppliers**

All Terrain Cycles Mansfield 03 5775 2724 Mt Buller 03 5777 6082 Blue Dirt Mountain Biking 0409 161 903 Mirimbah Shuttle 03 5777 5529 03 5777 7800 Lift Tickets

#### For more information

- Download the Mt Buller Live app for maps, contacts, accommodation and more
- Download the Roam app
- (maps stored offline for easy access)
- Check into bike.mtbuller.com.au for weekly
- trail status updates

# Call 03 5777 6077

#### DISCOVER

#### All Terrain Cycles

Village Square Plaza

Open weekends from December to April. Open daily in January.

- XC and DH MTB hire
- Parts, spares and repairs Retail offering

Mansfield 03 5775 2724 Mt Buller 03 5777 6082 atc@allterraincycles.com.au allterraincycles.com.au

#### Pump Track

Base of the Blue Bullet chairlift, Mt Buller Village

Mt Buller's modular pump track is great fun for everyone. Featuring numerous bumps, jumps and berms, it is suitable for all ages, and all types of bike.

#### SHUTTLES

#### Mirimbah Shuttles

Mirmibah - Mt Buller

Rides that finish at the bottom of the mountain (Mrimbah) including Delatite River Trail, and the Australian Alpine Epic are serviced by shuttles returning riders to the mountain top throughout the bike season.

Hourly shuttles on weekends from November to April. Daily in January.

#### Mirimbah - Mt Stirling

Shuttles operate between Mt Stirling's Telephone Box Junction (TBJ) and Mirimbah allowing riders to either finish or start a section of the Australian Alpine Epic from there.

Weekends from December to April. Daily in January.

03 5777 5529 (Bookings essential) enquiries@mirimbah.com.au mirimbah.com.au

#### **Northside Express Chairlift**

The chairlift will operate select dates from December to April, including the Xmas break, weekends in January and major event weekends.

03 5777 7800 info@skibuller.com.au bike.mtbuller.com.au

#### **Blue Dirt Gravity Shuttles**

Blue Dirt will operate gravity shuttles on weekends from December to April, outside the chairlift operating dates.

0409 161 903 ride@bluedirt.com.au bluedirt.com.au

### SAFETY

Mountain biking can be hazardous. Trails may include unmarked hazards. Riders attempting these tracks do so at their own risk. The trails shown are graded according to difficulty. Choose a trail that matches your fitness, ability and equipment. Ride within your limits. Let someone know where you are going, and when you plan to return.

#### This brochure is intended as a guide only.

#### **Emergency Markers**

Emergency markers are located throughout resort, identifying your position to emergency services. Call 000 and quote the number on the nearest marker Resort Management (03 5777 6077) may also be able to assist during business hours.

#### Emergency Marker MTB 001

#### **Shared Trails**

Mt Buller's trail network is shared by many users, including hikers, trail runners, and horse riders. Keep an eye out for the SHARED TRAIL signs. Stop, dismount and give way when approaching horses.



#### **Mountain Bike Conduct**

Head to bike.mtbuller.com.au for the Bike Buller MTB Code of Conduct

#### Bike Hygiene

To avoid the spread of unwanted weeds and pathogens, and to protect the Australian Alpine environment, please ensure all footwear, bikes and equipment are cleaned before you arrive, and after you leave the resort.

#### Loop 1 Start

Trails

Village Trail Head **Distance** 6.3km

a shuttle if you finish at Mirimbah.

Approx Time 30-45 mins

Family Trail, Soul Revival, One Tree Hill, Gang Gangs, Split Rock (good climb)

SUGGESTED LOOPS

If you're not sure where to start, the following loops are

great a way to explore Mt Buller's trail network, ranging

from introductory to intense! Don't forget to book

Finish Village

#### Loop 2

Village Trail Head 13km (add DRT=24km) Approx Time 1–2 hours (add DRT=2–3 hours)

Family Trail, Soul Revival, One Tree Hill, Gang Gangs, Picnic Trail\*, Cornhill, Medusa, Misty Twist, Clancy's, Wombat, Split Rock

Finish Village Alternative, head to Delatite River Trail (DRT) to finish at Mirimbah

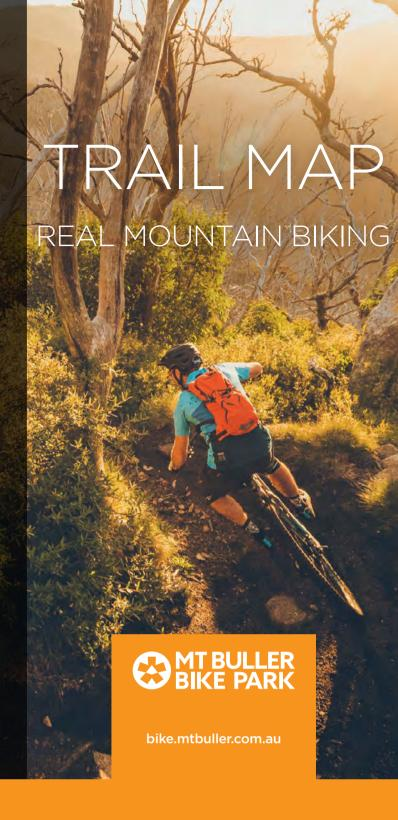
#### Loop 3

Village Trail Head Start Distance 22km Approx Time 2-4 hours

Family Trail, Soul Revival, One Tree Hill, Gang Gangs, Picnic Trail, Woolybutt, Stonefly Loop to River Spur Trail, Delatite River Trail

Mirimbah Finish





# **GRAVITY TRAILS**

bike.mtbuller.com.au

#### **TRAIL HEADS**

Top of the Northside Express chairlift (Spurs) area

#### **TRAIL FINISH**

Northside Express mid-load

# Fasy Intermediate Advanced

- Trails of varying difficulty from easy to advanced
- Includes steep, rough and rocky terrain
- Serviced by chairlift and gravity shuttles (weekends only)
- Ride out on Home Trail to Lower Tyrol car park for shuttles Full faced helmet required for all gravity trails other
- than Copperhead
- Downhill, trail or enduro bike with dual suspension

TRAIL			DISTANCE	SKILL LEVEL	TRAIL FEATURES
Home Trail	•		2.5km	••	Wide fire road
ABOM			2.2km		Super fun DH track with jumps, berms and rollers.
Copperhead		3	2.5km		Flow down trail on made single track
Outlaw		Ж	2km	•••	Technical corners, rock gardens and fast fire road.
International	•	(8)	2km		Steep, rocky,large jumps, drop offs, road gaps, fast fire road.

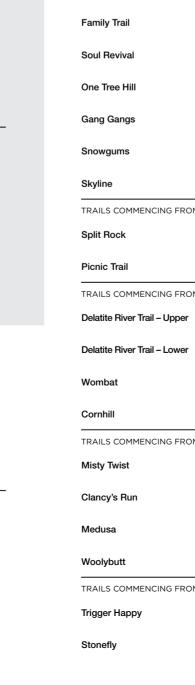
## **CROSS COUNTRY**

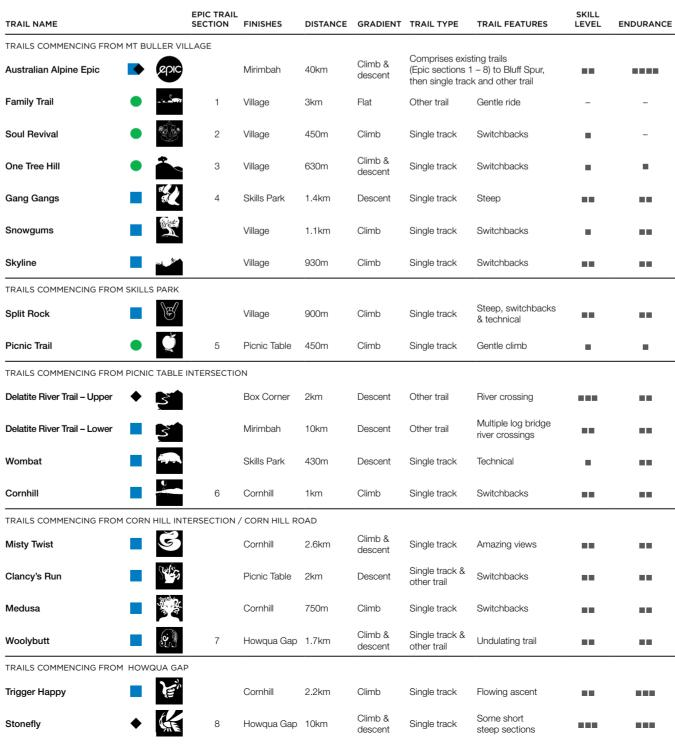
#### **TRAIL HEADS**

Village, Skills Park, Cornhill, Picnic Table, Howqua Gap

- LEGEND
- XC trails are free to ride
- Suitable for conventional mountain bikes
- Varied terrain including technical features and obstacles

			<ul> <li>Many trails are shared use – riders must give way to horses</li> </ul>				
TRAIL NAME	START	FINISH	DISTANCE	GRADIENT	TRAIL TYPE	SKILL LEVEL	ENDURANCE
LINKING AND ACCESS T	RAILS						
River Spur Trail	Mt Stirling	Joins Delatite River Trail	2.5km	Descent	Other trail	••	••
Woody's Shortcut	Delatite River Trail	Delatite River Trail	1.2km	Descent	Other trail	••	••
Plough Shed Entry	Mt Buller Road	Delatite River Trail	2.7km	Descent	Other trail		••
Box Corner Link	Mt Buller Road	Joins Delatite River Trail	700M	Descent	Other trail		





# AUSTRALIAN ALPINE EPIC TRAIL

The Australian Alpine Epic is the first IMBA accredited Epic trail in the Southern Hemisphere, offering a 40km endurance ride that descends over 1,600 meters from the top of Mt Buller down into the surrounding valley. Tough and exhilarating, it takes riders on a truly unique journey travelling through snowgum woodlands that exist nowhere else in the world, to treeless alpine summits, dropping off into cool ferny glades surrounded by granite monoliths, and finishing alongside a crystal clear mountain stream.

Grab a copy of the 'Epic' trail map from Alpine Central.

